



Table of contents

Introducing the Copernicus Programme

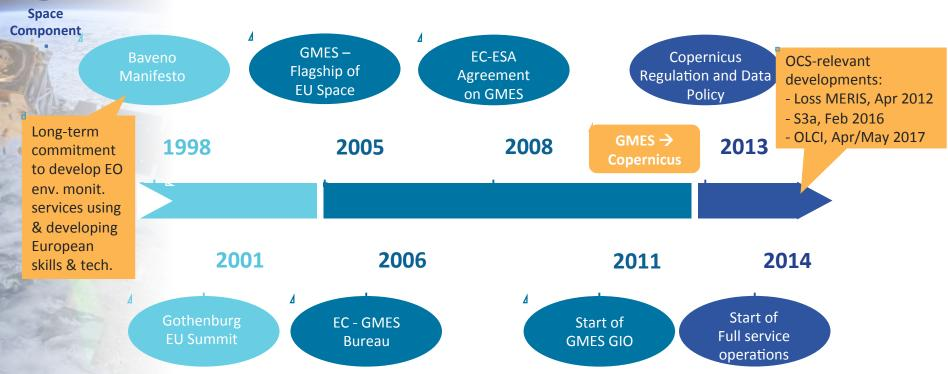
- History, main components
- ★ OCS-relevant aspects







COPERNICUS HISTORY







COPERNICUS FUNDING

From research to operations





€1.3Bn

€4.3Bn










Space

COPERNICUS ARCHITECTURE



6 services use Earth Observation data to deliver ... SPOT (MISS)















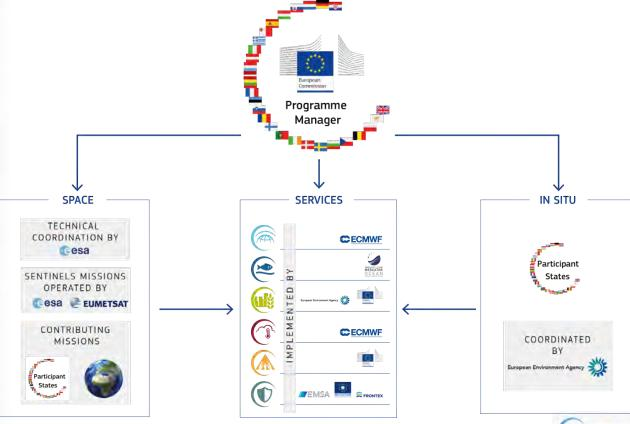






COPERNICUS GOVERNANCE



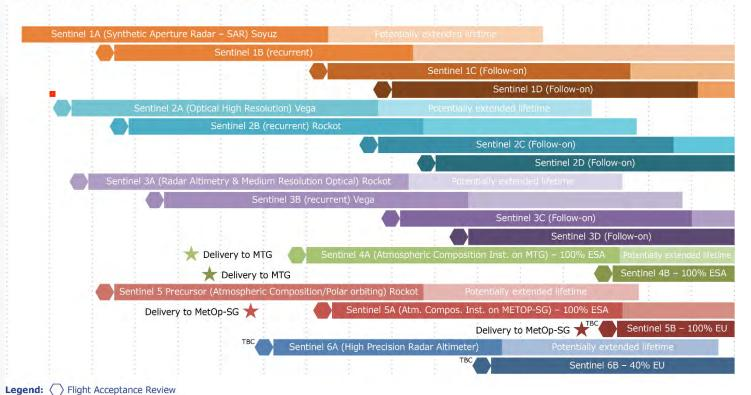




SENTINEL FAMILY DEPLOYMENT SCHEDULE

Space Component

2014 2015 2016 2017 2018 2019 2020 2021 2022 2023 2024 2025 2026 2027 2028 2029 2030



opernicus





The Six COPERNICUS SERVICES

FULL, FREE AND OPEN

Space Component

Monitoring the State of the Earth System Environment ...

Mercutar

Monitoring

Land Monitoring

Cocernicus

JRC JRC



(opernicus

Atmosphere Monitoring

Opernicus

Security

Security

opernicus

... Six cross-cutting
Thematic Services











Why is the marine sector so important?

- > "Blue Economy", 5 million jobs, gross added value almost €500bn/year
- ★ 90% of international trade is maritime.
- Half of the world's population lives within 100 km of coast
- EU coastline (where many human and economic activities take place) is 7 times longer than US, 4 times longer than Russia
- Global potential ocean energy resources exceed present and projected future energy needs
- The ocean plays a critical role in the climate system
- Therefore a major policy priority (International Ocean Governance, Blue Growth, Marine Strategy Framework Directive, EU Water Framework Directive, UN Sustainable Development Goals...)

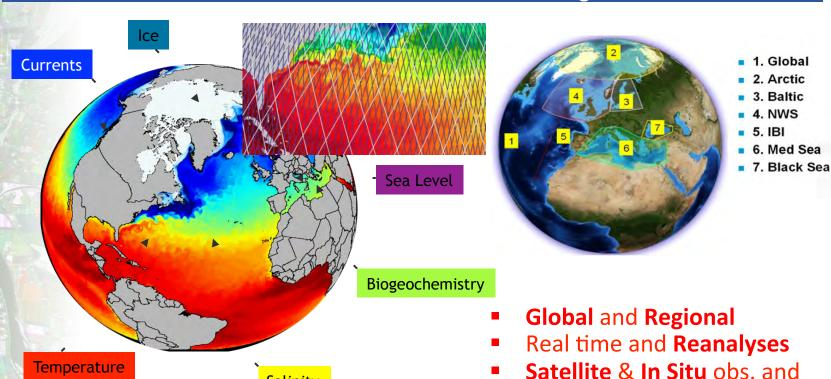








Marine Environment Monitoring Service



A 3D and consistent estimation of the ocean

Salinity



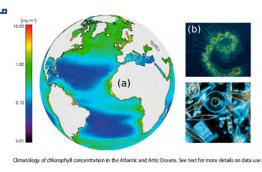


Models



Marine Service, key milestones

- CMEMS is fully operational since 2015, builds on the MERSEA/MyOcean research & pre-operational development heritage
- Copernicus Entrusted Entity: Mercator Océan
- Currently V3 running, 152 products, new release on 19 APR with waves
- V4 in preparation (in particular will bring improvements to biogeochemistry parameters, inclusion of Ocean Monitoring Indicators)
- Close to the 10k user mark
- Mainly EU, but also strong international use (America 16%, Asia 16%)
- 1st Ocean State Report published this year, will now be published annually (e.g., global chlorophyll):











H2020 research support

Micronekton distribution simulation, marine-resource mgmt


Assimilation of bio-Argo data


























Size-class chlorophyll assimilation

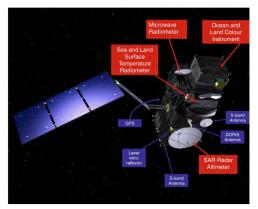






Sentinel support to ocean colour

- Sentinel 3a (soon joined by 3b, < 2-day revisit time)
- OLCI instrument, designed for both Ocean and Land acquisition, operated by Eumetsat
- OLCI builds on MERIS heritage (21 spectral bands, better S/N, on-board processing, 5 cameras, sun-glint attenuation)
- Complements other OC missions (SeaWiFS, MODIS, VIIRS)



- Sentinel 2a/b: hi-res multispectral designed for land cover
- Currently investigating potential to observe coastal regions
- Complementary to S3 thanks to high resolution (potential to look at coastal features such as river plumes, impact of wind farms...)













Marine Service use of ocean colour

- OLCI L2 data assimilated to give L3 & L4 OC products.
- Product portfolio includes biogeochemistry products (global 4km/regional 1km, multiyear model [15-30 yrs], nowcast/forecast, multiyear obs. [30 yrs], NRT obs. from satellites and in-situ).

•	Improvement	expected	with V4.
---	-------------	----------	----------

- All available in one place.
- R&D continues in this area:
 - H2020, Space/EO/Copernicus evol./Cross-cutting coastal area to be addressed, Q4 2017.
 - CMEMS Service Evolution call: Q4 2017.

Bio					
CHL:	Chlorophyll-a	Si:	Silicate		
02 :	Dissolved Oxygen	NH4 :	Ammonium		
N:	Nitrate	RadFlux :	Radiative Flux		
P:	Phosphate	Eup:	Depth of Euphotic Zone		
Phyto:	Phytoplankton	pCO2:	Carbon dioxide partial pressure		
Zoo:	Zooplankton	pH:	Ocean acidity		
PP:	Primary Production	SST	Sea Surface Temperature		
Fe:	Iron		No product available		









COPERNICUS IN BRIEF

Space Component

- The Copernicus programme (REGULATION (EU) No 377/2014) is a cornerstone of the European Union's efforts to monitor the Earth, its environment and ecosystems using Earth Observation.
- Provide policy makers, public authorities, scientists, businesses and citizens with accurate and timely information to better manage the environment.
- Provide data and information on a full, free and open basis.
- Foster economic development.

