

Advancing Global Ocean Colour Observations

Ocean Colour Vicarious Calibration Community requirements for future infrastructures

IOCS 2017 - Breakout Workshop#3

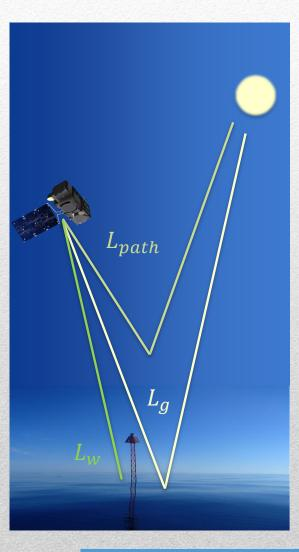


Goal of the workshop

- This workshop is a forum to discuss the requirements for the development & operation of future vicarious calibration infrastructures
- It is a **follow-up of the IOCS 2013 session** on System Vicarious Calibration (SVC) which expected to be "the start for additional international actions aiming at detailing specific requirements and methods for SVC of new missions like PACE and Sentinel-3"
- Expected outcome: get consensus on the requirements, ensure international harmonisation and rationalise efforts for the next decades (as part of the INSITU-OCR initiative).



Brief reminder of SVC



- Calibration of the sensor + algorithm system •
- Only solution today to reach specification on Lw
- Signal modelling:

Reconstruction of the true (targeted) signal: From atm. corr. Avoided Sea-truth

 $L_t^t(\lambda) = t_g(\lambda) \cdot \left(L_{path}(\lambda) + T(\lambda)L_g + t(\lambda)\mu_s C_s C_O(\lambda)L_{wN}^t(\lambda) \right)$

- Computation of gains at pixel level $g(\lambda) = \frac{L_t^{\iota}(\lambda)}{L_t(\lambda)}$
- Averaging over mission life time: unique $\bar{q}(\lambda)$
- Today's priority: review requirements for L_{wN}^{t}



BRDF

Workshop agenda

Part I: On-going activities & existing/under-development infrastructures

- 14:15 14:25 On-going SVC activities in Space agencies (EUMETSAT, ESA & NASA) C. Mazeran (Solvo), C. Lerebourg (ACRI-ST), S. Bailey (NASA/GSFC)
- 14:25 14:35 Overview and status of the HYPERNAV concept

Andrew Barnard (Sea-Bird Scientific)

14:35 – 14:45 Overview and status of the HARPOONS concept

Sean Bailey on behalf of Carlos Del Castillo (NASA/GSFC)

14:45 – 14:55 Overview and status of the MOBY-NET concept

Kenneth Voss (University of Miami)

14:55 – 15:05 Overview and status of the BOUSSOLE concept

David Antoine (CNRS-LOV & Curtin University)

Part II: Discussion on requirements for any future SVC programme

- 15:05 16:00 High level scientific and technical requirements (key aspects)
- 16:00 16:30 Operational requirements
- 16:30 16:50 Programmatic steps and international activities

16:50 – 17:00 Conclusion: coordinated message to IOCS

Part I: On-going activities & existing/under-development infrastructures



On-going SVC activity at EUMETSAT

- EUMETSAT is responsible for operating the Copernicus Sentinel-3 satellites, with ESA support, and delivering the marine data
- For SVC, the goal is to plan and develop the infrastructure required for decades of upcoming Copernicus Ocean Colour operations
- First step: on-going study "Requirements for Copernicus Ocean Colour Vicarious Calibration Infrastructure" (OC-VCAL)
 - Clear justification of SVC for Copernicus missions
 - Listing of SVC science and high-level technical requirements
 - Listing of SVC operational and service requirements
- Next step: ITT to define a preliminary design






NETSAT

On-going SVC activity at EUMETSAT

- Requirement report to be delivered to the European Commission in July 2017
- International Expert Review Team :
 - Agnieszka Bialek (cc. Nigel Fox) (NPL) metrology
 - Bryan Franz (NASA) vicarious calibration method
 - Carol Johnson (NIST) metrology, MOBY calibration
 - Craig Donlon (ESA) FRM4SOC
 - David Antoine (LOV) in situ infrastructure BOUSSOLE
 - Giuseppe Zibordi (JRC) in situ infrastructures
 - Hiroshi Murakami (JAXA) space instruments
 - Menghua Wang (NOAA) atmospheric correction
 - Vittorio Brando (CMEMS) Copernicus marine service
 - Young Je Park (KIOST) operational requirements
- Two reviews associated with international workshops:
 - ESA FRM4SOC workshop (21-23 Feb 2017)
 - This IOCS 2017 session



- Today's discussion: agree on the approach and key requirements
- Any feedback welcome after this meeting: constant.mazeran@solvo.fr ewa.kwiatkowska@eumetsat.fr



On-going activity at ESA: FRM4SOC



fiducial reference measurements for satellite ocean colou

https://frm4soc.org

• Overall objective

 To establish and maintain SI traceability of Fiducial Reference Measurements (FRM) for satellite ocean colour radiometry (OCR) with accompanying uncertainty budgets.

Activities

- Revision of measurement protocols and procedure
- Lab. and field inter-comparison exercises
- Workshop on vicarious adjustment (Feb. 2017):
 - Options for future European satellite OCR vicarious adjustment infrastructure (including approaches and value for money) for the Sentinel-3 OLCI and Sentinel-2 MSI A/B/C and D instruments
 - **Context**: SVC is essential to make the best out of S2 and S3 missions and ensure the required product quality for the next 20 years
 - Workshop objectives: Gather the international community to review approaches, operation, maintenance, address the in situ challenges, conclude with a consensus on the way forward



On-going activity at ESA: FRM4SOC



fiducial reference measurements for satellite ocean colour

https://frm4soc.org

- Workshop conclusions (report under preparation):
 - Key component: metrological foundation with 'hands-on' involvement of NMIs at all stages of development and operations
 - Increased effort on sensor characterisation, consolidation of uncertainty budgets
 - At least two SVC sites in Europe:
 - In priority, BOUSSOLE should be maintained and strengthened (more than 15 years expertise, long and valuable time series...)
 - A second site should be created, possibly in Eastern Med. A MOBY-net system could be envisaged.
 - In complement for larger CalVal purposes:
 - Autonomous radiometric systems (ProVals/HyperNav) should be encouraged in support of CalVal activities. These systems should follow FRM guide lines for SI-traceability and uncertainty budgets.
 - AERONET-OC as a proven system should be maintained and further developed



On-going activity at ESA: FRM4SOC



fiducial reference measurements for satellite ocean colou

https://frm4soc.org

- An IOCCG working group on vicarious calibration has been created and will benefit from the on-going activities (FRM4SOC, OC-VCAL, ROSES ...)
 - <u>http://ioccg.org/group/vicarious-adjustment/</u>
 - Co-chairs:
 - Christophe Lerebourg, ACRI-ST, France
 - Carol Johnson, NIST, USA
 - Ewa Kwiatkowska, EUMETSAT, Germany

Members:

- David Antoine, Curtin University, Australia
- Ken Voss, University of Miami, USA
- Nigel Fox, NPL, UK
- Marlon Lewis, Dalhousie University, Canada
- Bryan Franz, NASA GSFC, USA
- Hiroshi Murakami, JAXA, Japan
- Sean Bailey, NASA GSFC, USA
- Andrew Banks, NPL, UK
- Craig Donlon, ESA/ESTEC, Netherlands
- Constant Mazeran , Solvo, France
- Emmanuel Boss, University of Maine, USA



On-going activity at NASA

- ROSES 2014 Ocean Color Remote Sensing Vicarious (In Situ) Calibration Instruments
 - Solicited proposals for the development of in situ instrumentation explicitly for vicarious calibration of satellite-based ocean color remote sensors
 - 3 proposals selected (presentations to follow)
 - 3-year award ending this FY
 - A follow-on has yet to be announced
- PACE Project Science Office has been focusing a lot of attention on overall measurement uncertainties, including the development of a complete uncertainty budget



Part II: Discussion on community requirements for any future SVC programme



High level scientific and technical requirements

15:05 – 15:25 Approach to define requirements (uncertainty, stability)
15:25 – 15:45 Requirements on the SVC process and site
15:45 – 16:00 Sources of uncertainty and example of quantified budget



What approach to define requirements?



Requirements on the SVC infrastructure are driven by the **uncertainty budget of the gains (e.g. to reach 0.5% TOA)**

- Requirements are **not directly** defined by applications
- Existing infrastructures provide guidance



Justification for the gain uncertainty (e.g. 0.5% TOA) are driven by requirements on OC products:

- Open ocean, climate applications: 5% on Lw in the blue
- **Coastal applications**: unknown. Effort should focus on AC



Focus on **System** Vicarious Calibration and on **standard** atmospheric correction (Gordon & Wang)

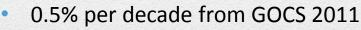
$$\frac{u(L_w^{\overline{cal}})}{L_w^{\overline{cal}}} = u(\bar{g}) / \left(\frac{t_g t_{up} L_w^{\overline{cal}}}{L_t}\right) \rightarrow 5\% \text{ for } L_w \text{ with } tL_w / L_t = 10\% \text{ requires } u(\bar{g}) = 0.5\%$$



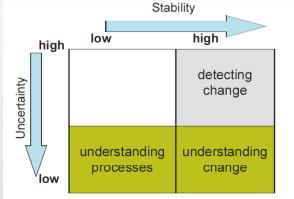
What quality required in OCR?



- **Commonly accepted radiometric uncertainty requirement** for CDRs: 5% (k=1) in the blue-green for open ocean (Gordon 1987, GCOS 2011)
- Long-term stability is key attribute for CDRs, but which requirement on stability?



- 1% from Ohring et al. 2004: "somewhat arbitrary" by simple rule of "1/5"
- Predicted change from numerical model (S. Dutkiewicz): 1% per decade for most of the ocean

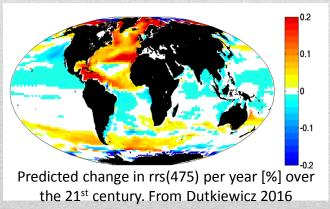


Uncertainty and stability requirement for CDR. From Ohring et al. 2004



What metric to assess stability?

- Ohring 2004: Stability is measured by the maximum excursion of the short-term-average measured value of a variable under identical conditions over a decade
- Zibordi et al. 2015: $(\sigma_{\bar{g}}/\bar{g})/\sqrt{N_y}$





What requirements on the SVC process?



What justification in the Level-1 calibration for one unique $\overline{g}(\lambda)$?

- Characterisation and monitoring of sensor SRF (including out-of-band)
- Correction for ageing. Use of lunar or on-board device for verification.
- Across-track relative calibration. E.g. OLCI on-board diffuser and BRDF characterisation; what for scanner?
- Non-linearity correction



What requirement on the L_w^t in the VIS, in terms of SVC process?

• Choice of water type (meso/oligo) only driven by the uncertainty budget

 $\sigma_{g} = \sqrt{\left(\frac{\sigma_{L_{wN}^{t}}}{L_{wN}^{t}}\right)^{2} + \left(\frac{\sigma_{C_{Q}}}{C_{Q}}\right)^{2} \frac{t_{g} t \mu_{s} C_{s} C_{Q} L_{wN}^{t}}{L_{t}}}{L_{t}} \quad \begin{array}{l} \text{Mesotrophic waters may minimize } L_{w}^{t}/L_{t} \text{ but increase } \sigma_{L_{w}^{t}} \text{ and } \sigma_{C_{Q}} \end{array}$

• Calibration in radiance or reflectance: use of L_{wN}^t or $L_{wN}^t/E_s^t * F_0$?



How to evaluate various SVC options? Assess global impact of SVC?

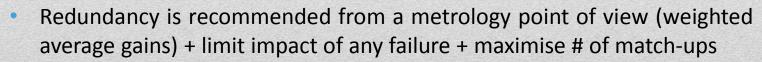
Need high-quality validation dataset (Fiducial Reference Measurements)

What requirements at the SVC site?

• Assuming a low uncertainty in L_w^t is achieved (cf. full unc. budget):



- **Temporal stability?** An ideal external calibration source is one that is nearly constant in time and able to be viewed from different orbit configurations (Ohring 2004)
- Spatial homogeneity? To be assess by in situ measurements
- Characterisation of water IOPs? Depth-extrapolation, BRDF correction
- What atmospheric measurement (used for site selection & QC)?
 - Need characterisation by dedicated space mission for aerosol (not OC mission) + field measurement (LIDAR, AERONET) at least during one year
 - During operation, monthly measurement of AOT(λ)
- Can multiple sites be used? What requirement on the "super-site"?



 Requirements: strict equivalence in terms of uncertainty, traceability, protocols, observation conditions. Statistical proof of equivalence of gains



Sources of uncertainty



Completeness of the uncertainty sources?

	OC-VCAL ID	Uncertainty source				
In situ radiometer (Lw)	In situ Lw measurement					
	OC-VCAL-RD-14	Spectral resolution				
	OC-VCAL-RD-15	Spectral calibration				
	OC-VCAL-RD-16	Stray-light				
	OC-VCAL-RD-17	Radiometric calibration & stability				
	OC-VCAL-RD-18	Angular response				
	OC-VCAL-RD-19	Immersion factor				
	OC-VCAL-RD-20	Thermal stability				
	OC-VCAL-RD-21	Dark current				
	OC-VCAL-RD-22	Polarisation sensivity				
	OC-VCAL-RD-23	Non-linearity response				
	OC-VCAL-RD-24	Noise characterisation				
	OC-VCAL-RD-25	Environ. conditions (like-to-like rule)				
	OC-VCAL-RD-26	Shading				
	OC-VCAL-RD-27	BRDF				
	OC-VCAL-RD-28	Depth-extrapolation				
	OC-VCAL-RD-29	Surface propagation				
	OC-VCAL-RD-30	Data reduction				
		Other effects				
	Total uncertainty on in situ Lw					
Lw post-processing and	In situ Lw post-processing and match-up					
	OC-VCAL-RD-39	Spectral integration to satellite SRF				
Lw post-processing and	OC-VCAL-RD-40	BRDF correction to satellite geometry				
match-up	OC-VCAL-RD-41-42-43	Match-up process				
materiap	Total uncertainty on post-processed in situ Lw for match-up					
	SVC gains					
Gain computation	OC-VCAL-RD-44 Individual gains (Eq. 23)	Individual gains (Eq. 23)				
Guin computation	OC-VCAL-RD-44	Averaging (Eq. 22)				



Uncertainty budget - Example



Examples to be discussed

• Random and systematic components in the averaging: $\sigma_{\bar{g}}^2$

$$= \left(\frac{\sigma_g^{rand}}{\sqrt{N}}\right)^2 + \left(\sigma_g^{syst}\right)^2$$

OC-VCAL ID	Uncertainty source	rel_unc(400)		rel_unc(412)		rel_unc(443)	
OC-VCALID	Uncertainty source	rand.	syst	rand.	syst	rand.	syst
	In situ Lw measurement						
OC-VCAL-RD-14	Spectral resolution		0.50%		0.50%		0.50%
OC-VCAL-RD-15	Spectral calibration		0.10%		0.10%		0.10%
OC-VCAL-RD-16	Stray-light		0.75%		0.75%		0.75%
OC-VCAL-RD-17	Radiometric calibration & stability		2.00%		2.00%		2.00%
OC-VCAL-RD-18	Angular response						
OC-VCAL-RD-19	Immersion factor	0.05%		0.05%		0.05%	
OC-VCAL-RD-20	Thermal stability	0.30%		0.30%		0.30%	
OC-VCAL-RD-21	Dark current						
OC-VCAL-RD-22	Polarisation sensivity	0.20%		0.20%		0.20%	
OC-VCAL-RD-23	Non-linearity response		0.10%		0.10%		0.10%
OC-VCAL-RD-24	Noise characterisation						
OC-VCAL-RD-25	Environ. conditions (like-to-like rule)	0.50%		0.50%		0.50%	
OC-VCAL-RD-26	Shading		1.00%		1.00%		1.00%
OC-VCAL-RD-27	BRDF	0.30%		0.30%		0.30%	
OC-VCAL-RD-28	Depth-extrapolation	1.00%	1.00%	1.00%	1.00%	1.00%	1.00%
OC-VCAL-RD-29	Surface propagation	0.25%		0.25%		0.25%	
OC-VCAL-RD-30	Data reduction	3.00%		3.00%		3.00%	
	Other effects						
Total uncertainty on in situ Lw		3.25%	2.61%	3.25%	2.61%	3.25%	2.61%
In si	tu Lw post-processing and match-up						
OC-VCAL-RD-39	Spectral integration to satellite SRF		0.20%		0.20%		0.20%
OC-VCAL-RD-40	BRDF correction to satellite geometry	1.00%	1.00%	1.00%	1.00%	1.00%	1.00%
OC-VCAL-RD-41-42-43	Match-up process	5.00%		5.00%		5.00%	
Total uncertainty on post-processed in situ Lw for match-up		6.04%	2.81%	6.04%	2.81%	6.04%	2.81%
	SVC gains						
OC-VCAL-RD-44	Individual gains (Eq. 23)	0.30%	0.14%	0.30%	0.14%	0.42%	0.20%
OC-VCAL-RD-44	Averaging (Eq. 22)	0.04%	0.14%	0.04%	0.14%	0.06%	0.20%
Total uncertainty on mission average gain		0.15%		0.15%		0.21%	

In this example: $\frac{L_g t C_Q L_w^t}{L_t} = 5\% \text{ at } 400, 412$ = 7% at 443



Operational requirements

16:00 – 16:10 Field operation and maintenance
16:10 – 16:20 Data access and timelines
16:20 – 16:30 Service operation & science



Field operation & maintenance



What rotation?

- Frequency of rotation of 4 to 6 months (max)
- Maybe limited to some component of the structure
- Continuity between deployment



What routine maintenance?

Divers for cleaning and checking anomalous measurements



What autonomous field operation?

- Store all measured data (optical + platform + environmental)
- Continuous transmission to the lab



Data access and timelines



What access?

- Data publicly and freely available on a website
- Documentation on measurement protocols, field operation, quality level
- Raw data, Lw data, history of calibration
- Automated graph
- Open source code to process raw data to Lw
- Rigorous version management system
- Levels of data quality (cf. AERONET-OC)
- Different levels of uncertainty depending on levels of data quality
- Sampling strategy programmed according to LEO/GEO acquisition



What latency?

- For early phase of mission: quick delivery (one week)
- With reduced quality for NRT monitoring: daily or weekly
- With highest quality for SVC (after post-calibration): after several

Service operation & science



What type of operation is required?

- **Operational component** for SVC. For Copernicus: rely on Service Level Agreement (SLA)
- **Evolutionary and science component**. Research activity possibly funded by other programmes
- What requirements to run a sustainable SVC service?
 - Service aligned on the mission lifetime (e.g. Copernicus)



- Long-term funding. Cost driven by the characterisation, calibration and maintenance, not the equipment.
- Contingency funding in case of emergency
- Sustainable team with demonstrated experience, training, redundancy of PI
- Joint development and operation with a NMI



Programmatic steps and international activities

16:30 – 16:40 International harmonisation16:40 – 16:50 Programmatic steps



International harmonisation

- What could be the required actions for international harmonisation?
 - Link with CEOS and IOCCG, in particular INSITU-OCR
 - Create an IOCCG task force and or Working Group
 - Harmonisation in infrastructure? Intercomparison in Lu measurement with a dedicated transfer instrument (with similar radiometric quality)
 - Harmonised protocols
 - Consistent uncertainty budget assessment (metrology)
 - Data and code sharing
 - Training



Programmatic steps



In US: next steps after the ROSES call?

In Asia and Oceania:

- Plans for GOCI-II (KIOST)?
- Plans for the Kavaratti buoy in Arabian Sea (ISRO)?
- Buoy off Australia?
- In Europe:
 - Conclusions of FRM4SOC workshop:
 - Two sites in Europe, including BOUSSOLE
 - Long-term investment is critical (initial purchase and installation but also adequate funding for on-going operations in terms of updates/ upgrades, maintenance, and consistent staffing that develops and retains expertise
 - What should be the next steps towards a SVC programme?
 - Step1: Scientific, technical and operational requirements (EUMETSAT report)
 - Step2: Preliminary design, project plan and costing
 - Step 3: Technical definition, specifications, detailed design
 - Step 4: Development, testing and demonstration in the field
 - Step 5: Operation

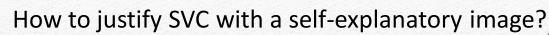


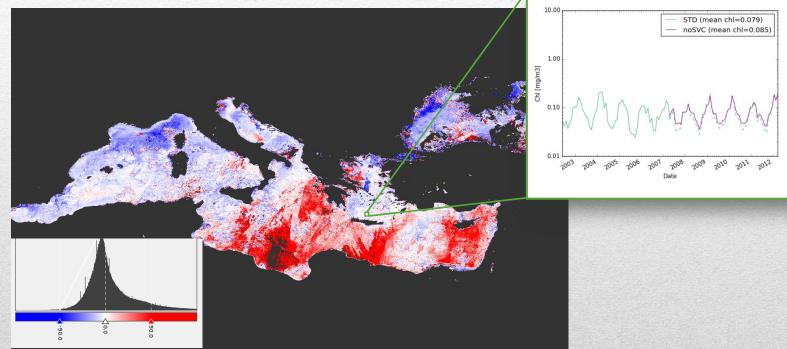
Conclusion



Message to decision-makers







Impact of vicarious calibration on chlorophyll-a concentration, as measured by MERIS over the Med Sea in April 2008. The relative change (in %) is due to disabling vicarious calibration.



Coordinated message to IOCS

- Goal: identify ONE highest priority for SVC, captured in a single sentence, to be discussed during the final IOCS Q&A session with space agencies
- Suggestion:

Main priority for operational SVC is to ensure sustainable resources (people and infrastructure) along the complete lifetime of current and future OC missions

