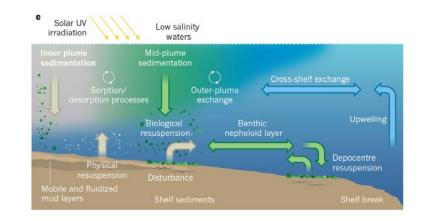
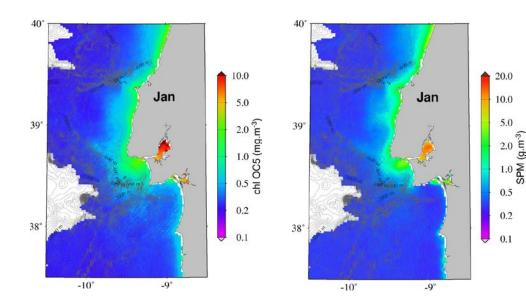
Carbon cycle in the coastal ocean

Hubert Loisel LOG







Between land and open ocean, the coastal ocean gathers a great variety of environments (delta, estuaries, coastal shelves, etc) where very contrasted physical and biological processes occur.

Strong disproportion between

Surface areas of continental shelves

7-10% of global

ocean area

Role in the carbon cycles and budgets

10-30% of global marine primary production

30–50% of inorganic carbon

Around 80% of organic carbon burial in sediments

Could contribute up to about 50% of the organic carbon supplied to the deep open ocean

Despite their crucial role in the global carbon cycle, the diverse sources and sinks of carbon and their complex interactions in these waters remain poorly understood.

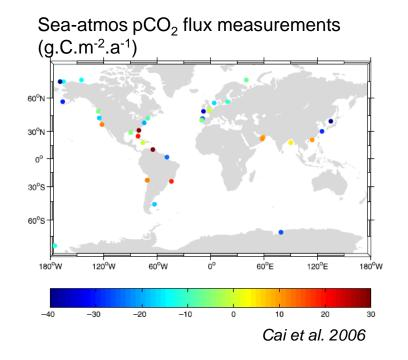
It has been postulated that the coastal ocean, as a whole, has shifted from a net heterotrophic to an increasingly net autotrophic state (*Bauer et al., 2013*).

The OCR community can bring important insights to our understanding on the coastal ocean carbon

- Although it is important to establish whether such a shift has occurred, if it has, its exact magnitude and timing remain highly uncertain.
- ✓ What are the stocks and flux of DOC and POC ?
- What is the real contribution of coastal water to ocean global carbon cycle ?

This hypothesis is substantiated by:

- results from coarse-grained box models
- small amount of in situ data.



Due to the large temporal scales involved, ocean color (and new high spatial resolution sensors) observations can bring relevant information over this highly dynamics interface in terms of carbon recycling

Problem to face and where to go ?

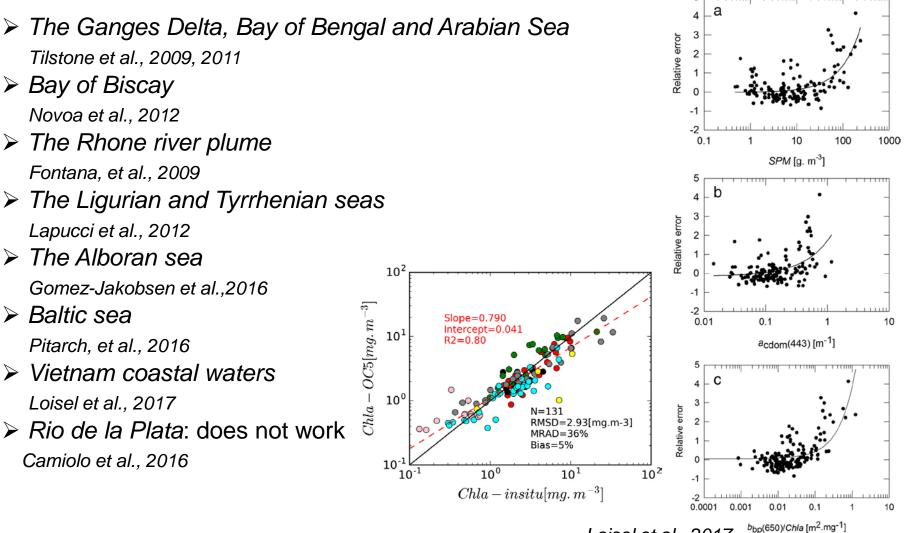
- Atmospheric corrections
- Large bio-physical variability which directly drives the bio-optical algorithms accuracy for the estimation of Chl, DOC, POC, and SPM
- How to deal with the vertical dimension ?
- Adapted strategy for validation activities in coastal waters (strong spatial heterogeneity and temporal variability)
- The complexity of coastal waters imply to develop synergistic approaches based on the use of other satellite (active/passive), in situ, and models information

While *Chl* is the main open ocean color product over open ocean water, its retrieval over coastal waters is still challenging, despite some recent progresses.

Many regional or global Chl algorithms based on different bands and methods are available:

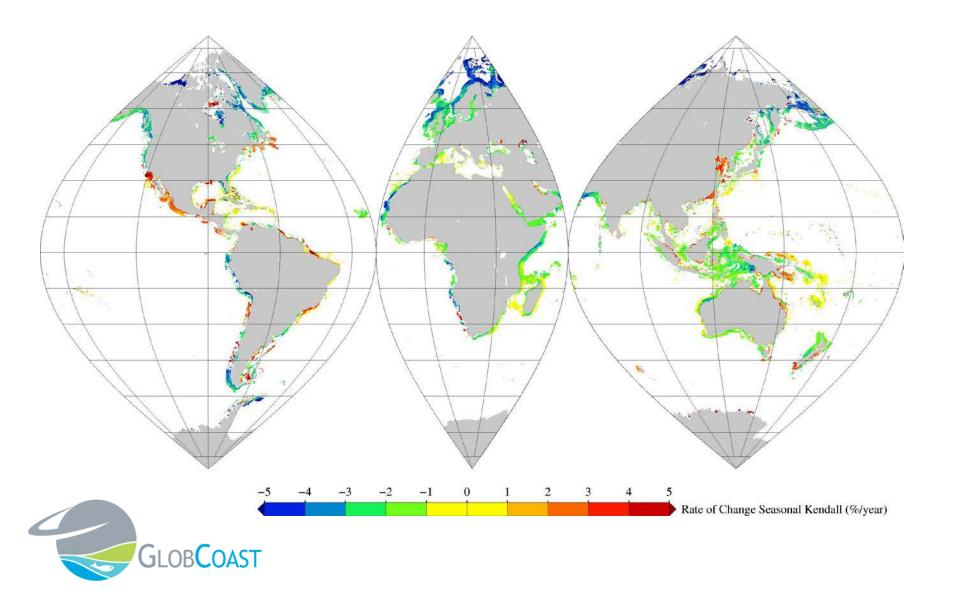
- Carder et al., 2009 semi-analytical/empirical 675 nm Chla=w[Chl]_{sa}+(1−w)[Chl]_{emp}; and w=[0.03−a_{ph}(675)]/0.015
- Tassan (1994) empirical approach (443/555) and (412/490)
- Cannizarro and Carder (2006) empirical approach visible and red bands
- Siswanto et al., (2011) empirical based on the Tassan's formulation
- Dall'Olmo et al., 2003; Gitelson et al., (2009); Gurlin et al. (2011) empirical based on red and NIR bands
- D'Alimonte et al. (2012) MLP all bands
- Gohin et al. (2002) semi-analytical all bands
- > Brewin et al. (2015) semi-analytical $a_{ph}(676)$ (GIOPs) and assumption on the $a_{ph}^{*}(676)$ value

+ Review for the detection of phytoplankton blooms (not only Chl) has been done by Blondeau-Patissier et al. (2014) The OC5 algorithm seems to be a plausible way to assess Chl in coastal areas, but it should be confirmed with a global match-up exercise (and improvements should be done in very turbid areas)



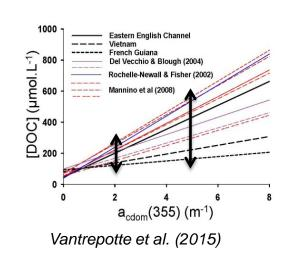
Loisel et al., 2017 ^{bbp(650}

Chl trend over the MERIS time period



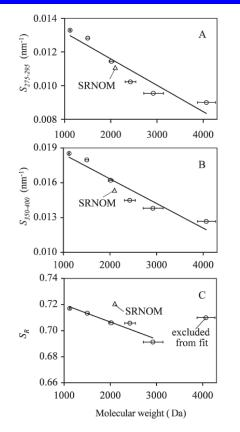
In contrast to open ocean waters, DOC, can be estimated in coastal waters, especially in waters with DOC terrigenous origin.

DOC vs. CDOM have been largely documented but highly variable

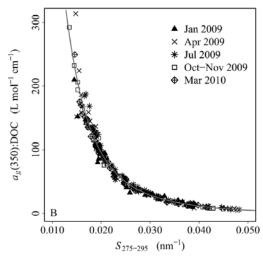


G. M. Ferrari, (2000); Del Vecchio and N. V. Blough, (2004); Guéguen, et al. (2005); Del Castillo and R. L. Miller (2008); Mannino et al. (2008); Lopez, et al. (2012); L. Yang et al., (2013); Rochelle-Newall et al., (2014).

CDOM slope in the UV domain represents a relevant indicator of DOM molecular weight



Algorithms have been developed to assess DOC from terrigeneous origin

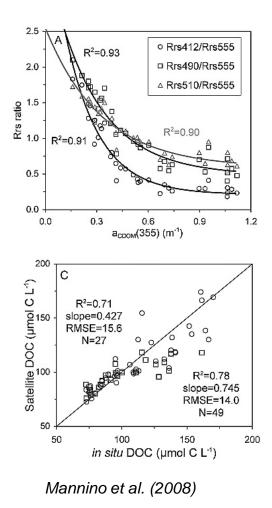


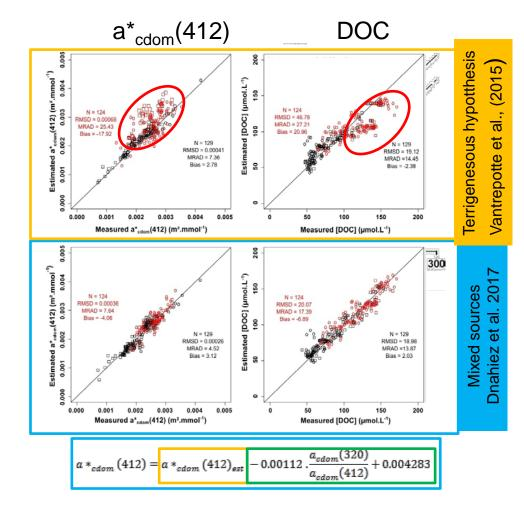
Fichot and Benner (2012)

J. R. Helms et al. (2008)

Fichot and Benner (2011, 2012) Vantrepotte et al. (2015)

While regional/seasonal approaches have shown promising results to assess DOC, a recent study has shown that the more generale approach based on the a_{cdom} spectral slope may accounted for marine produced DOM



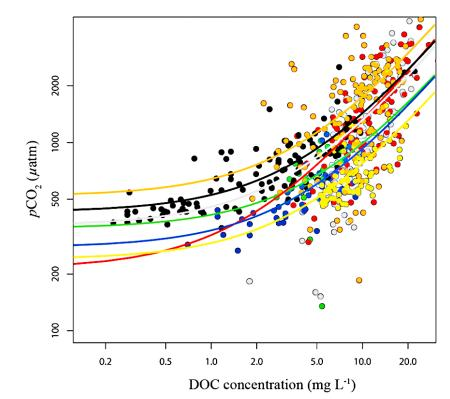


Danhiez et al. (2017) and Loisel et al., 2014 for a_{cdom}

DOC could also, combined with other information such as SST and SSS, be used to estimate pCO_2 from OCR over coastal areas.

Based on observations gathered over 112 lakes in Norway, the concentration of DOC, has been identified as a key driver of partial pressure of CO_2 (pCO_2)

(Larsen et al., 2011)

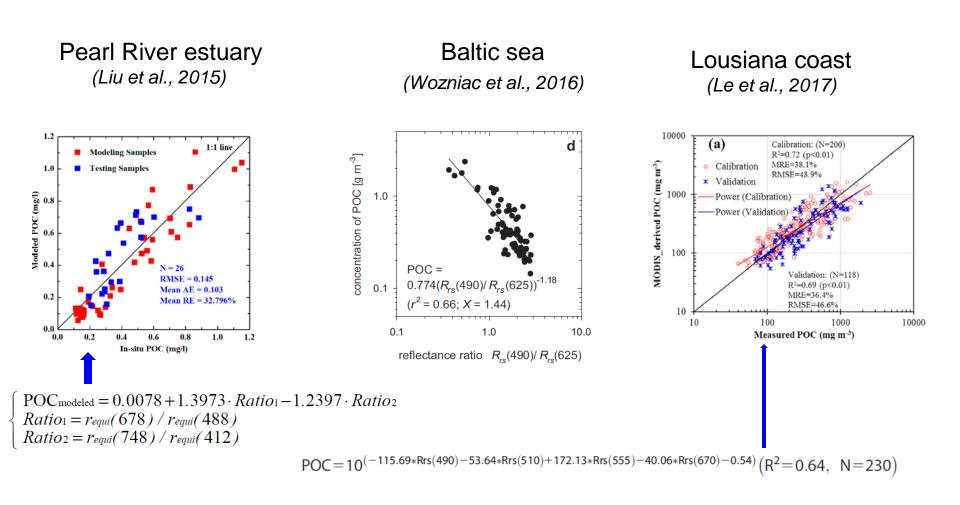


Gamma-GLM models

What about coastal areas?

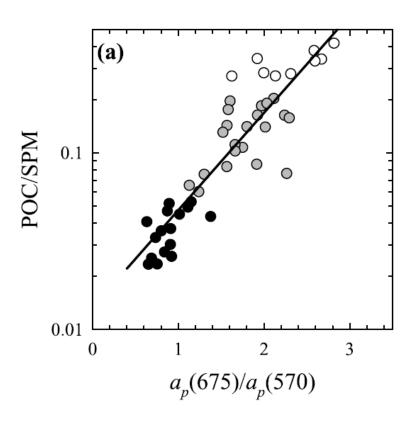
Such relation has to be studied

While standard open ocean approaches can not be applied to assess POC in coastal waters (shown in many studies), recent empirical (regional) algorithms have been developed to assess POC in coastal areas.



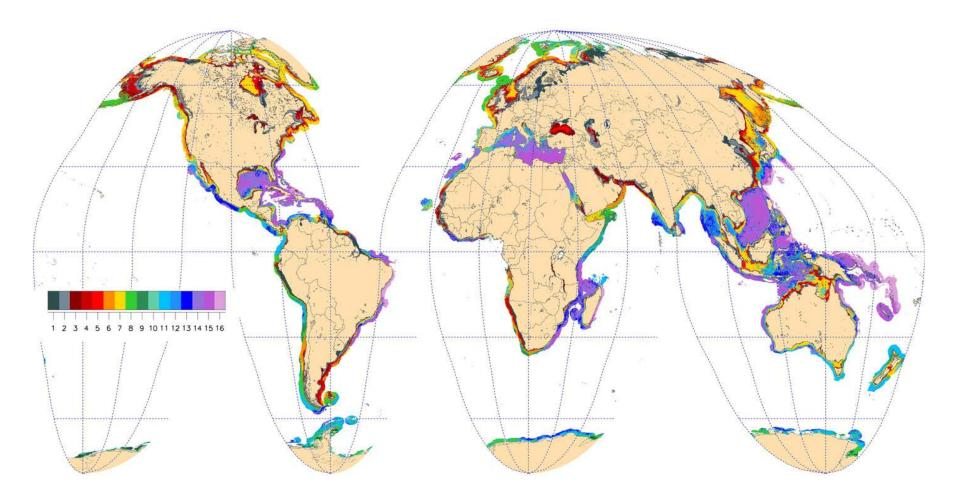
Semi-analytical approaches could provide a good alternative to empirical/regional approaches for the assessment of POC over global coastal waters

Semi-analytical approach (Wozniak et al., 2010)



- Multi-step algorithm
- ➢ Require a good retrieval of SPM, $a_p(675)$, and $a_p(570)$ $a_p = a_{nw} - a_{cdom}$ $a_p = a_{phy} + a_{nap}$
- This relationship seems robust (ok over the LOG data set)

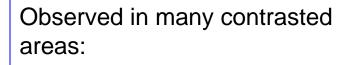
An accurate assessment of Chl, DOC, and POC at global scale is tightly related to our capacity to account for the large bio-optical variability of these bio-optically complex waters.



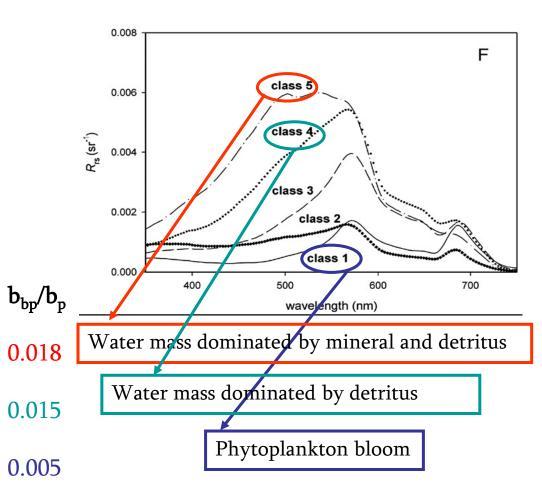
15 classes for the global coastal ocean

Melin and Vantrepotte, 2015

A tight relationship does exist between a radiometric class and a bio-optical environment

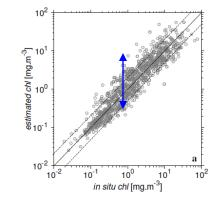


Tokyo Bay Feng et al., 2005 English Channel Lubac and Loisel, 2007 Bay of Bengal and Arabian sea Tistone et al., 2011 Eastern English Channel/Southern north sea/French Guyana Vantrepotte et al., 2012



The scatter observed during development and validation phases is not randomly distributed but, instead, bio-optically organized

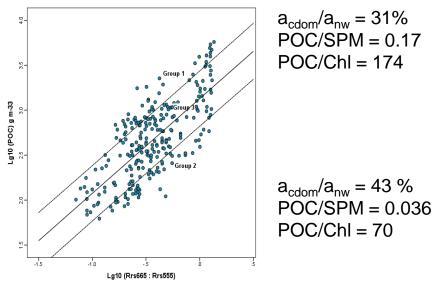
Chl validation



	Whole OC4v4	Whole OC3M	b _{bp} /Chl OC4v4	a _{phy} /Chl OC4v4	a _{cdm} /a _{nw} OC4v4	b _{bp} /Ch1 OC3M	a _{phy} /Ch1 OC3M	a _{cdm} /a _{nw} OC3M
RMS-W RMS-1 RMS-4 AD-W	25.25	24.80	23.29/21.8 24.30/23.2 30.42/27.0 -0.59/-3.02	25.48 24.80 24.37 4.25	25.48 21.70 28.61 4.25	24.76/24.47 31.48/32.28 27.07/23.93 -8.26/10.2	24.62 30.22 21.89 -4.06	24.62 25.74 25.73 -4.06
AD-1 AD-4			-17.18/- 17.2 20.75/ 18.4	-9.85 10.50	-9.14 13.74	-27.48/ -28.9 12.87/ 13.4	-21.05 5.11	-15.73 4.09

Chl is over-estimated in waters with specific IOP values higher than averaged values, and vice versa

POC development



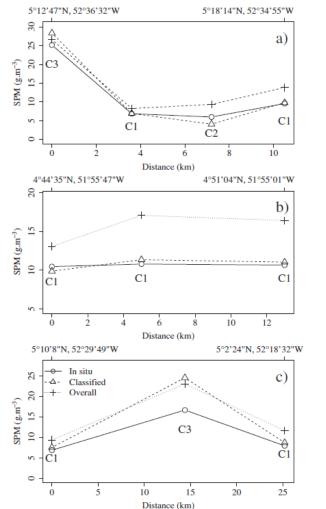
Confidence Interval (individual 70%)

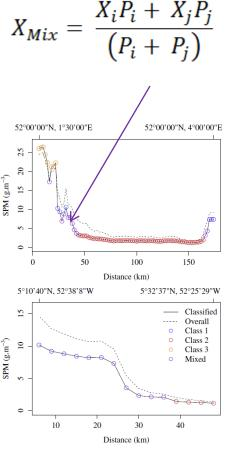
The POC vs. R_{rs}(red)/R_{rs}(green) is greatly controlled by the bio-optical environment

Loisel et al., 2010 and poster of Trung Kien Tran

Classification-based algorithms are promising avenue for a better assessment of Carbone Related Parameters in coastal areas, but require a very large data set for a their development.

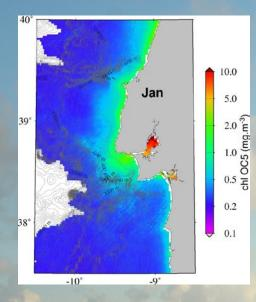
- A trade-off between a limited number of class and their representativeness should be found
- Bio-optical algorithms should be developed for each class (which imply a limited number of class)
- Inversion over mixed pixels is obtained using a weighted function where the belonging probability of a given class is provided by the novelty detection technique (*Melin et al., 2011*)

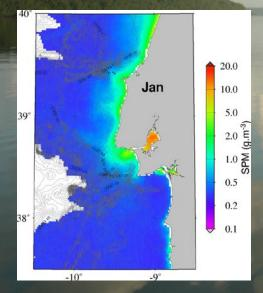




Vantrepotte et al., 2012

- Where are the critical shortcomings and needs? A common global Chl, POC, DOC, IOPs, Rrs data base for coastal waters.
- What is ready for operational agencies to pick up? SPM (in g.m⁻³) DOC-terrestrial
- Algorithms development and validation: what actions are needed?
 - A global inter-comparison of Chl, SPM, DOC algorithms is needed (and can be done quickly – for SPM already some studies)
 - Class based algorithms should be developed
- What is needed from in situ observations?
 - Vertical information on Chl, POC, and DOC (besides other standard measurements)
- What are the priority directions, evolution of needs?





Obrigado

C