# EUMETSAT OPERATIONAL OCEAN COLOUR DATA SERVICES



## Ewa J. Kwiatkowska



## 15-18 June 2015, San Francisco

## www.eumetsat.int

- Operational satellite data provider, user-driven and service-oriented
- Mandatory, Optional and Third party satellite programmes
- Satellite Oceanography Data served Centrally and through Ocean and Sea Ice SAF
- Operator of the Sentinel-3 Marine Centre of the EC



opernicus programme

Member states

# SUPPORTING OPERATIONAL OCEANOGRAPHY

DELIVERING INTEGRATED DATA THE METEOROLOGICAL AND OCEANOGRAPHIC COMMUNITIES



MONITORING WEATHER AND CLIMATE FROM SPACE



# **EUMETSAT** activities in support of EC Copernicus

## (Committed under the current Agreement with the EU)



**Atmosphere Monitoring** 

delivery of operational marine data and support services
Marine Monitoring

Operation of satellites (Sentinel-4, Sentinel-5 as part of MTG and EPS-SG) and delivery of operational **atmosphere** data and support services

Operation of satellites (Sentinel-3, Jason-3, Sentinel-6 / Jason-CS) and

Delivery of selected Mission Data services, incl. **Third Party data** (building on operational cooperation established by EUMETSAT with U.S., China, India, Japan, Russia...)

### (Possible support if requested by the EU)



**Climate Change** 

Support for Copernicus Climate Change monitoring service

Support for the EC for User Requirements for Copernicus Marine, Atmosphere and Climate Services



esa



full and oper

# EUMETSAT support for marine service and global users



# **Copernicus Sentinel-3 Marine Mission**

Marine L2 products – dissemination from the EUMETSAT Marine Centre:

OLCI FR 300m Ocean Colour RR 1200m

SLSTR Sea Surface Temperature

## SRAL

opernicus

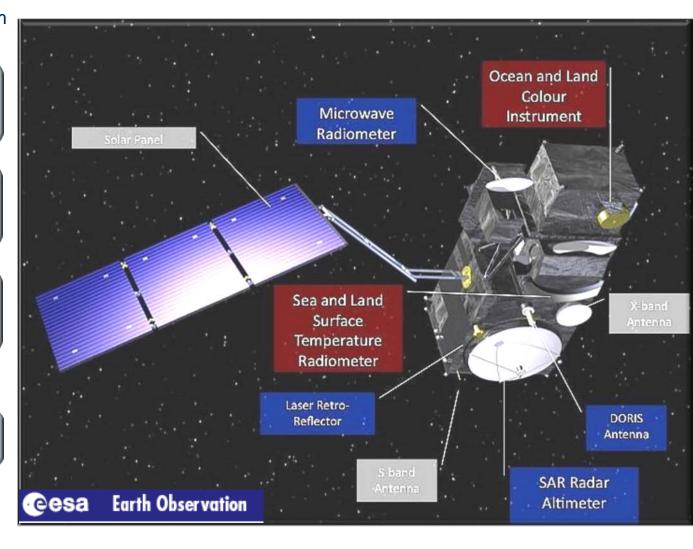
Sea Surface Topography

Land L2 products – ESA dissemination

Global L1 products – dissemination by both ESA and EUMETSAT

Atmospheric products in development

Payload Data Ground Segment (PDGS) tested at EUMETSAT

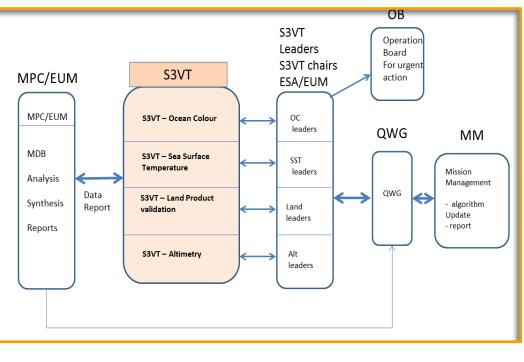



EUMETSAT

## Expected S3A launch 31 Oct 2015; S3B in 2017

# **Sentinel-3 Mission Performance Framework**

- ESA/EUMETSAT joint Quality Working Groups (including QWG-OLCI)
- Mission Performance Centre (ESA contract)
- EUMETSAT Mission Performance Activities in-house
- ESA/EUMETSAT joint Sentinel-3 Validation Team







# **Sentinel-3 Validation Team – Ocean Colour**

- S3VT established jointly by ESA and EUMETSAT
- Based on a rolling call, continuously open
- Provision of independent validation evidence, support to OLCI cal/val
- Coordination and recommendations on field instrument calibrations, measurement round-robins, protocols, standardization, inland waters
- Early access to Sentinel-3 data (including some internal products)

Please contact ewa.kwiatkowska@eumetsat.int or marc.bouvet@esa.int for more information or to join S3VT



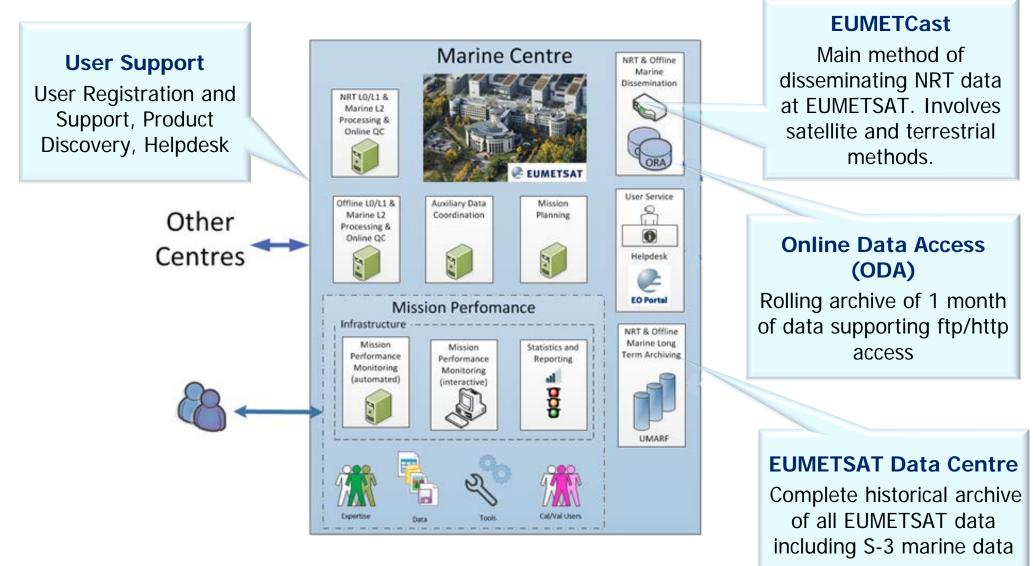
Last meeting: http://www.eumetsat.int/w ebsite/home/News/Confere ncesandEvents/DAT\_23262 54.html

eesa

Project Lead	Country	Institution	Project 116e
Alikas Krista	ESTONIA	Tartu Observatory	Increasing quality of above water spectral measurements in lakes/turbid waters
Antoine David	FRANCE	Laboratoire d'Océanographie de Villefranche	BOURIOLE
Babin Marcel	GANADA	Université Laval, UMI Takuvik	OLCI data validation in the Canadian Arctic
Barciela Rosa	UK	Met Office	Validation of Sentinel-3 Sea Ocean Colour data in Met Office global carbon cycle models
Bernard Stewart	SOUTH APRICA	Council for Scientific and Industrial Research	Validation and Development of OLCI Products for Southern African Eutrophic Waters
Bracher Astrid	GERMANY	Alfred-Wegener-Institute for Polar and Marine Research	Validation of OLCI ocean colour products with focusing on high latitudes (OCVAWI)
Brockmann Carsten	GERHANY	Brockmann Consult	Pixel Classification Validation
Brotas Vanda	PORTUGAL	Centre of Oceanography, Faculty of Sciences, Univ. Lisbon	Ocean colour validation on subtropical North East Atlantic
Bryere Philippe	FRANCE	ACRE-ST	MCGS-OCV: Marine Collaborative Ground Segment - Ocean Colour Validation
Chemi Halk	FRANCE	LOV, Université Plorre et Marie Curie	Original radiometric in-situ autonomous profiling floats for OLCI vicarious calibration & validation (RADPLOA'
D'Alimonte Devide	PORTUGAL	Faculty of Science and Technology, New Univ. of Lisbon	Technical assistance for the validation of OLCI marine products in selected European basins
Darecki Miroslaw	POLAND	Institute of Oceanology of the Polish Academy of Science	Validation and development of optical/biological S3 products for the Baltic optically complex waters (VABAX
DiGlacomo Paul	USA	NOAA	NOAA/NESDES Center for Satellite Applications and Research (STAR) Validation Support for S3: Ocean Color
Dogilotti Ane	ARGENTINA	Instituto de Astronomía y Físice del Especio	Validation of ocean color products in the Rio de la Plata (RdP-VAL)
Dorandeu Joel	FRANCE	Mercator-Ocean	HyOcean coordinated contribution to the Sentinel-3 Validation Team
Fearns Peter	AUSTRALIA	Curtin University	Western Australian Sentinel 3-based Ecosystem Honitoring
Fischer Jürgen		Institute for Space Science, Free University Berlin	OWAG - OLCI Water Vapour Retrieval and Correction of Atmospheric Gases
Hunter Peter			Validation of Sentinel-3 OCLI level-2 products over UK and International lakes: GloboLakes-G3VT
laely John 💦			Segres Validation Ocean Chipur Portugal
Jarmet Cédric			Imper Cold L1 - 2 products in various complex worldwide coastal webars
Kelvu Meti	USA		I anth product a to an arrest Enneystem
Kneepe Els	BELGIUM	VITO	
Knox Nichola Marta	SOUTHARICA	South African National Space Agency	South African validation or une concernance in the south of Surface Temperature products
Kratzer Susanne	SWEDEN	Department of Systems Ecology, Stockholm University	Sentinel-3 validation in Swedish optically complex waters (NW Usalic cus and Lake Vilnem)
Krębel Adam	POLAND	Depart. of Physical Oceanography (DPO), Univ. of Gda/ek	Predicting and monitoring of cyanobacterial blooms in the Baltic Sea from space
Larouche Plarre	CANADA	Institut Meurice-Lamontagne	Canadan Sentinel-3 validation program (CS3VP)
	UK	Plealytics Ltd	Systematic analysis of Sentinel-3 OLCI and SLSTR data uncertainties
Hartorene Stéphene		Earth Research Institute - UC Santa Barbara	Oosen Color in situ experiments from 2 sites (Bermude-BBOP & S. California-Pnil) in support of OLCI sensor
Heister Gerhard	USA	NASA	Global evaluation and analysis of OLCI ocean color products
Hornis Edward	SPAIN	Instituto de Clencies Herines de Andelucia, CSIC	Validation of S3 ocean colour biophysical products in the large, high sediment load Guadeiquivir estuary
Moses Wesley 3.	USA	Navel Research Laboratory	Validation of Coastal Aquatic Biophysical Products from OLCI
Oliveira Paulo	PORTUGAL	Instituto Portugués do Mar e de Atmosfera	S3OCV.PT - Sentinel-3 Ocean Colour Validation off Portugal
Peters Stanf	NETHERLANDS		GLaSS-S3VAL - Global LAkes Sentinel Services - Sentinel 3 VALIdation
Röttgers Rödiger	GERHANY	Heimholtz-Zentrum Geesthacht	Validation of ocean colour data in coastal waters
Ruddick Kevin	BELGIUM	Royal Beiglen Institute of Natural Sciences	Beigian AERONET for Ocean Colour validation (BEL-AERONET) [Hypenspectral VIS/NIR radiometers (HYPERN
Santoleri Rosalla	ITALY	ONR-Estituto di Scienze dell'Almosfera e del Olima	Validetion of OLCI Ocean Colour data in the Mediterranean Sea (MedVOLCI)
Schroeder Thomas	AUSTRALIA	CSIRO Land & Water	AUS-OCIVE: Australian Ocean Coastal Inland Validation Beerdae
Shum C.K.	USA	Ohio State University	Land-Ice Surface Validetion Experiment Using the Sentinel-3 Constellation of Radar Altimeters (LTVE-S3)
Silo-Calzada Ana	SPAIN	Environmental Hydraulics Institute of Cantabria	Monitoring the State and Evolution of Cantabria's Marine and Terrestrial Ecosystems
Sørensen Kal	NORWAY	Norwegian Institute for Water Research	Norwegien Sentinel-3 OLCI and SLSTR products validation
Tilstone Gavin	UK	Plymouth Marine Laboratory, UK	Validation of S3 level 2 OLCI products in the Atlantic Ocean and coastal waters of the Western English Chara
Torres Jesus M.	SPAIN	University of Vigo	Regional colour algorithms for HABs prediction models (HABCOL)
WDest Alfred	SWITZERLAND	École Polytechnique Fédérale de Lausanne	Ground truthing in Alpine Lakes (GTIALP)
Zhu Xenhua	China	Netional Ocean Technology Center	The validation of Sentinei-3 in China sea

"to engage world-class validation expertise and activities to complement Sentinel-3 routine validation and ensure the best possible outcomes for the Sentinel-3 Mission"

# Access to products from EUMETSAT Marine Centre

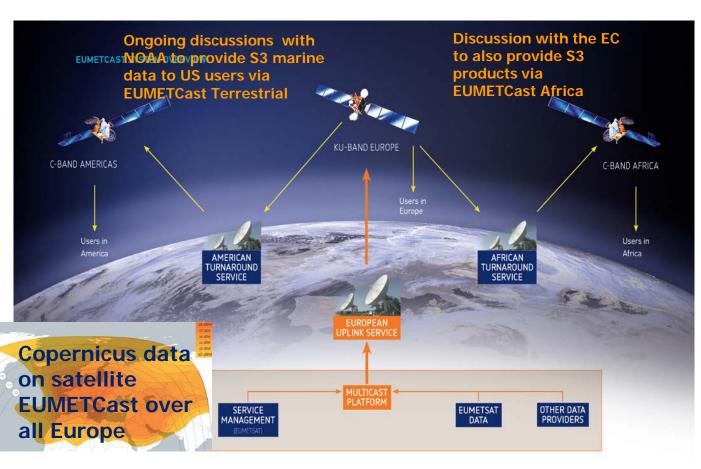


## opernicus





# **EUMETCast**



Satellite Net Bandwidth Dec 2014:

- 22.5 Mbps EUMETCast-Europe
- 2.55 Mbps EUMETCast-Africa
- 1.8 Mbps EUMETCast-Americas

Satellite Service Status Dec 2014:

- 41 Data Providers
- 2329 European Users

One-stop-shop for many data streams via a single pick-up point

## Satellite dissemination

- Data retransmission via telecommunication satellites
- Off-the-shelf, commercially available DVB reception components (like satellite TV)
- European coverage only, a possibility for EUMETCast-Africa

# Terrestrial multicast dissemination tested

- High speed internet network
- GÉANT in Europe, Internet2 in the US, Asian partner networks
- Scalable data provision to EUMETSAT bilateral partners
- Beginning of Demonstration Service in 2016

opernicus





## **EUMETSAT Sentinel-3 data dissemination**

Timeliness Categories	EUMETCast	ODA	Data Centre	
Near Real Time (NRT) – 3h	$\checkmark$	$\checkmark$	$\checkmark$	
Short Time Critical (STC) – 48h	$\checkmark$	$\checkmark$	$\checkmark$	
Non Time Critical (NTC) – 30d		$\checkmark$	$\checkmark$	
Reprocessed – ad hoc			$\checkmark$	

Product Types	EUMETCast	ODA	Data Centre
User Products (all users)	√ (selected)	$\checkmark$	$\checkmark$
Internal Products (authorised users)		$\checkmark$	$\checkmark$
Datasets (all users)		$\checkmark$	$\checkmark$







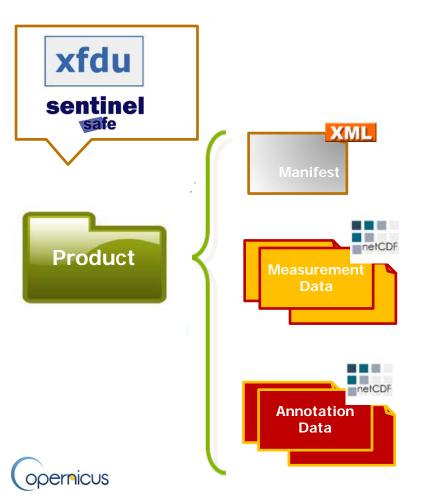
# **EUMETSAT Sentinel-3 user marine products**

Product	EUMET Cast	ODA	Data Centre	Timeliness	Resolution	Size per orbit uncompressed (GB)	Product Unit Length
SLSTR L1 RBT		$\checkmark$	$\checkmark$	NRT, NTC	full	69.5	Frame [3 min]
SLSTR L2 WST	$\checkmark$	$\checkmark$	$\checkmark$	NRT	full	2.3	Full orbit dump
(GHRSST L2P)		$\checkmark$	✓	NTC	full	2.3	Full orbit
OLCI L1 EFR	✓	✓	✓	NRT	full	28.6	Frame [3 min]
		$\checkmark$	✓	NTC	full	28.6	Frame [3 min]
OLCI L1 ERR	✓	✓	✓	NRT	reduced	1.9	Full orbit daylight [2666 sec]
		✓	✓	NTC	reduced	1.9	Full orbit daylight [2666 sec]
OLCI L2 WFR		$\checkmark$	✓	NRT, NTC	full	28.4	Frame [3 min]
OLCI L2 WRR	✓	✓	✓	NRT	reduced	1.9	Full orbit daylight [2666 sec]
		✓	✓	NTC	reduced	1.9	Full orbit daylight [2666 sec]
SRAL L1B	$\checkmark$	$\checkmark$	✓	NRT, STC	full	0.42	Full orbit dump
		$\checkmark$	$\checkmark$	NTC	full	0.42	Half orbit
	$\checkmark$	$\checkmark$	$\checkmark$	NRT, STC	full	0.2	Full orbit dump
SRAL L2 WAT		$\checkmark$	$\checkmark$	NTC	full	0.2	Half orbit
opernicus Cesa Eumetsat							

## Sentinel-3 data format and Level-2 marine products

Cesa

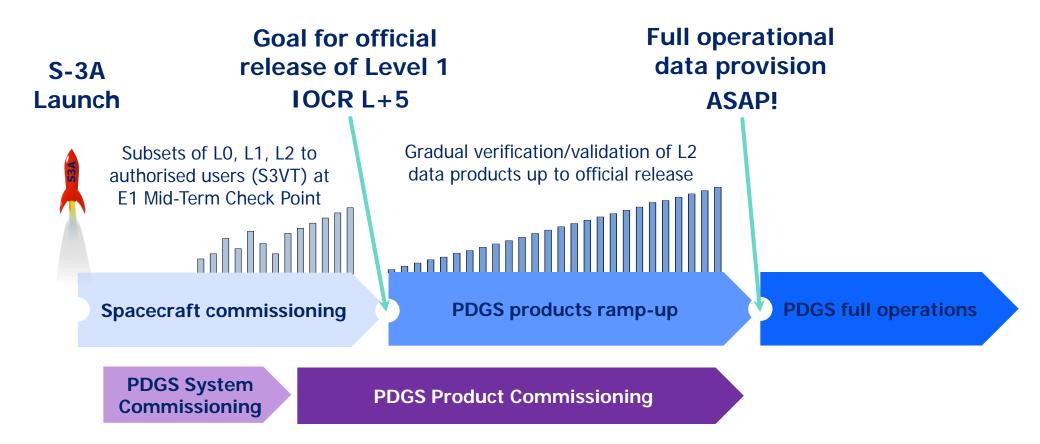
Sentinel-3 product package is a folder holding a collection of XML and NetCDF files (raw binary for some internal products)



Sentinel-3 Level-2 marine products	spatial resolution
Water-Leaving Reflectances (16 bands)	300m, 1.2km
Chlorophyll Concentration for open ocean waters	300m, 1.2km
Chlorophyll Concentration for coastal waters	300m, 1.2km
Total suspended matter concentration	300m, 1.2km
Diffuse attenuation coefficient	300m, 1.2km
Coloured Detrital and Dissolved Material absorption	300m, 1.2km
Photosynthetically active radiation	300m, 1.2km
Aerosol Optical Depth over water	300m, 1.2km
Aerosol Angstrom exponent over water	300m, 1.2km
Integrated Water Vapour Column	300m, 1.2km
Sea Surface Temperature (GHRSST L2P)	1km
1Hz, 20Hz Ku and C band parameters (LRM/SAR), waveforms	300m



## **Timeline for data product availability**









# **EUMETSAT EO Portal: central registration portal**



## Subscription to data services

- EUMETCast
- Online Data Access
- EUMETSAT Data Centre (Long Term Archive)

## **EO Portal**

<u>eoportal.eumetsat.int</u>

#### **Product Navigator**

<u>navigator.eumetsat.int</u>

**User Notification emails** 

#### Helpdesk

Email: <u>ops@eumetsat.int</u>

EUMETSAT

# **EUMETSAT Copernicus Sentinel-3 web**

- Information on data products and formats
- Information on data
   access
- Test Data Sets
- Tools
- Dedicated areas for communication about mission status
- Dedicated areas for communication about mission performance; including with S3VT





Near-Real-Time (NRT): products shall be available to the users within 3 hours after sensing. Short-Time-Critical (STC): products available to the users within 48 hours after sensing. Non-Time-Critical (NTC): products available to the users within 1 month after sensing.

The tables below list more details about the marine products that will be generated from the Copernicus Sentinel-3 satellite.



IASI

GOME-2

TRAINING

@EUMETSAT USERS

**RELATED LINKS** 

Mercator Ocean

**EUMETSAT and Copernicus** 

#### ALTIMETRY OCEAN COLOUR

Ocean colour products							
NAME	INSTRUMENT	*TYPE/ TIMELINESS	MEASUREMENT DATA FILES	COVERAGE	DATA ACCESS		
OLCI L1 RR(1km) Mediterranean (NRT)	OLCI	OL_1_ERRNRT	All	Mediterranean	ODA Data Centre		
OLCI L1 RR(1km) Mediterranean (NTC)	OLCI	OL_1_ERRNTC	All	Mediterranean	ODA Data Centre		
OLCI L1 RR(1km) North Atlantic (NRT)	OLCI	OL_1_ERRNRT	All	North Atlantic	ODA Data Centre		

# Launch in October!



### **EUMETSAT is looking forward to serving the Ocean Colour Community**







